Education needs analysis of primary school places in Reigate and neighboring areas.

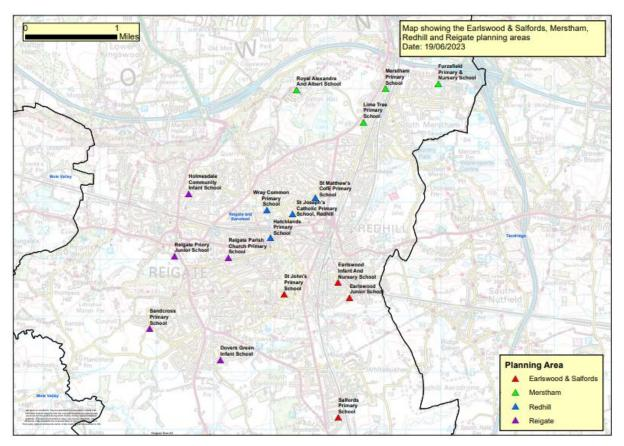
This document is an updated version of <u>Annex 4</u> of the consultation papers for provision of primary school places in Reigate, published on 27 November 2023. The previous version was based on data from the School Census in January 2023 and forecasts produced in November 2022; this version is updated with data from the School Census in October 2023 and forecasts produced at the end of December 2023.

Current situation

Reigate Priory Junior School is in the pupil planning area of Reigate. The neighbouring pupil planning areas are Redhill, Earlswood & Salfords, and Merstham. A pupil planning area is a group of schools within the local authority which is used for the purpose of assessing current and future pupil demand for school place provision.

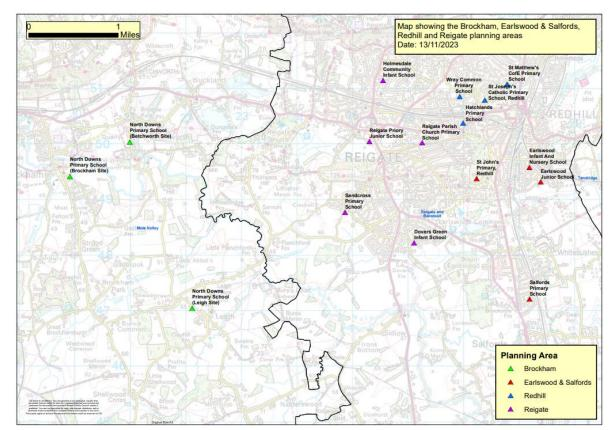
The map below shows Reigate primary pupil planning area and neighbouring pupil planning areas within Reigate & Banstead.

Map 1: Primary planning areas map – Reigate, Redhill, Earlswood & Salfords and Merstham





Map 2 below shows the planning area of Brockham which is the nearest planning area to the west of Reigate. North Downs Primary School is a two-form entry school on three sites shown below. All pupils in years 3 to year 6 are based at the Brockham site which is over 5 miles away from schools in the Reigate planning area. A small number of pupils who live in the wards of Reigate and South Park & Woodhatch attend North Downs Primary School.





Sustainability Strategy and School Organisation Plan

The <u>Sustainability Strategy</u> sets out Surrey County Council's approach and commitment to ensuring the sustainability of all our settings and schools. Following national trends, falling birth rates mean that the number of schools places needed is expected to fall in primary schools in most areas across Surrey over the forecast period. As schools receive per pupil funding and plan staffing and resources based on their published admission number (PAN), if there are too many school places in an area schools become vulnerable to financial difficulties. Therefore, Surrey County Council shares forecasts annually with schools across planning areas to consider increasing or reducing the number of places in an area.

The <u>School Organisation Plan 2022-2032</u> sets out Surrey County Council's plans for providing education close to home. It highlights the likely demand for school places over a 10-year forecast period and likely strategies or changes that may be required



to both meet the statutory duty to provide sufficient school places and ensure the sustainability of all schools. Admission Authorities publish admission arrangements annually and any reduction in PAN is subject to public consultation in line with the <u>School Admissions Code 2021</u>.

Current capacity in the Reigate planning area

There are 5 schools in the primary planning area of Reigate. 2 Infant Schools, 1 Junior School and 2 Primary Schools (1 with an additional intake in Year 3).

There is capacity for 11 forms of entry (330 places per year group) across the 5 schools. The forecasts show a sustained need for 10 forms of entry in the area (300 places per year group). 7% vacant places were reported across all schools in the planning area in the School Census October 2023. The number of pupils is lower in year R to 2 following a fall in birth-rates hence the reduction in PAN at Holmesdale Community Infant School from September 2023. This is expected to stabilise, forecasting a need for around 300 places in Year R over the forecast period.

Figure 1: School census	October	2023 –	number	of pupils	at schools in the
Reigate planning area					

	Yr R	Yr 1	Yr 2	Yr 3	Yr 4	Yr 5	Yr 6	YrR- Yr6
Total Number of pupils in planning area	284	308	297	306	313	311	318	2137
Capacity	330	330	330	330	330	330	330	2310
Vacant Primary Places	46	22	33	24	17	19	12	173
Vacant Primary Places (%)	14%	7%	10%	7%	5%	6%	4%	7%

Current capacity in the Redhill planning area

Redhill planning area is the closest neighbouring area to north Reigate and Holmesdale Community Infant School. There is capacity for 9 forms of entry (270 places per year group) across the 4 schools. The School Census October 2023 shows that currently with 9 forms of entry in the area there is 8% vacant places across all schools. The number of pupils is lower in year R to 2 following a fall in birth-rates. The forecasts predict between 1 to 2 forms of entry surplus places in year R over the forecast period.

Figure 2: School census October 2023 – number of pupils at schools in the Redhill planning area

	Yr R	Yr 1	Yr 2	Yr 3	Yr 4	Yr 5	Yr 6	YrR - Yr6
Total Number of pupils in planning are	245	247	249	262	245	234	229	1711
Planned Primary Places	270	270	270	270	270	270	240	1860
Vacant Primary Places	25	23	21	8	25	36	11	149
Vacant Primary Places (%)	9%	9%	8%	3%	9%	13%	5%	8%



Forecasts for the Reigate primary planning area

The table below shows the number of children expected to come forward into Reception and year 3 over the forecast period, alongside the number of places available in those year groups across all schools in the planning area of Reigate.

The forecasts include demographic trends, the birth rate and mid-year population estimates, and the effects of pupil movement trends (between schools, in and out of boroughs/districts/county etc) as well as additional pupil yield from housing calculated from housing permissions and trajectories provided by the borough/district council. This projection shows forecast pupil numbers if all housing comes forward as and when planned, but this cannot be guaranteed.

The school-based report allows us to show how many pupils are predicted to need a mainstream school place across a group of schools in a planning area. Residence based reports are included later in this document and allow us to show how many pupils living in a ward in Surrey are expected to need a mainstream school place across the whole of Surrey.

Figure 3: Number of places forecast in year R and year 3 from Sept 2024 to Sept 2032 (Edge forecasts published December 2023)

			Reigate			
School year	Year R places	Year R Forecast	Surplus / Deficit	Year 3 places	Year 3 Forecast	Surplus / Deficit
2024-25	300	267	33	330	296	34
2025-26	300	302	-2	330	303	27
2026-27	300	292	8	330	286	44
2027-28	300	293	7	330	263	67
2028-29	300	294	6	330	298	32
2029-30	300	294	6	330	290	40
2030-31	300	293	7	330	292	38
2031-32	300	293	7	330	292	38
2032-33	300	291	7	330	290	40

School name	Year R Places	Year 3 Places
Holmesdale Community Infant School	90	
Dovers Green School	90	
Reigate Priory Community Junior School		150
Sandcross Primary School	60	120
Reigate Parish Church Primary School	60	60
Total places in planning area	300	330

It is noted that due to a decline in birth rates Holmesdale Community Infant School reduced from 4 forms of entry (Published Admission Number (PAN) of 120) to 3 forms of entry (Published Admission Number (PAN) of 90). Therefore, the number of places in year R reduced from 330 to 300 in the primary planning area of Reigate in September 2023. It is being considered whether there should a reduction of junior places in Sept 2026 to match the reduced number of infant places from Sept 2023. Any reduction in PAN would be subject to consultation in line with the <u>School Admissions Code</u>. A reduction in PAN is not permanent and admission authorities can increase back to the original capacity in future years.

Neighbouring planning areas

Figure 4 shows the forecasts for the four primary planning areas closest to Reigate. There are expected to be 18% to 22% surplus places in year R in Redhill over the forecast period, 5% to 18% in Earlswood & Salfords, 0% to 20% in Merstham and - 6% to 25% in Brockham. The forecasts below are school based which means they predict the number of pupils who are expected to need a school place across a



group of schools. As there is over 1 form of entry surplus places forecast in Redhill, schools in this area may need to consider reducing their published admission number. The forecasts are based on trends in pupil movement. As the number of places available increases pupil movement is likely to change based on parental preference. In the short-term there may be a need to reduce the number of places across Reigate and the three planning areas below to ensure schools are sustainable. However, the later years of the forecast are less accurate, and it is not yet known if there will be a long-term need to reduce the number of places across the 4 planning areas. It is Important to maintain capacity for future years when numbers could increase.

Figure 4: Number of places forecast in year R and year 3 from Sept 2024 to Sept 2032 in neighbouring planning areas (Edge forecasts published December 2023)

			Redhill			
School year	Year R places	Year R Forecast	Surplus / Deficit	Year 3 places	Year 3 Forecast	Surplus / Deficit
2024-25	270	212	58	270	239	31
2025-26	270	232	38	270	242	28
2026-27	270	225	45	270	252	18
2027-28	270	224	46	270	215	55
2028-29	270	224	46	270	236	34
2029-30	270	222	48	270	229	41
2030-31	270	221	49	270	229	41
2031-32	270	221	49	270	227	43
2032-33	270	220	49	270	224	46

Earlswood & Salfords								
School year	Year R places	Year R Forecast	Surplus / Deficit	Year 3 places	Year 3 Forecast	Surplus / Deficit		
2024-25	210	172	38	210	158	52		
2025-26	210	199	11	210	192	18		
2026-27	210	193	17	210	187	23		
2027-28	210	193	17	210	162	48		
2028-29	210	192	18	210	188	22		
2029-30	210	191	19	210	182	28		
2030-31	210	191	19	210	182	28		
2031-32	210	191	19	210	180	30		
2032-33	210	190	19	210	179	31		

Merstham								
School	Year R	Year R	Surplus	Year 3	Year 3	Surplus		
year	places	Forecas	/ Deficit	places	Forecas	/ Deficit		
2024-25	148	119	29	208	154	54		
2025-26	148	147	1	208	153	55		
2026-27	148	141	7	208	149	59		
2027-28	148	140	8	208	131	77		
2028-29	148	139	9	208	161	47		
2029-30	148	137	11	208	156	52		
2030-31	148	135	13	208	154	54		
2031-32	148	133	15	208	152	56		
2032-33	148	131	15	208	149	59		

	Brockham							
School	Year R Year R Surplus Year 3 Year 3 Surpl							
year	places	Forecas	/ Deficit	places	Forecas	/ Deficit		
2024-25	60	64	-4	64	64	0		
2025-26	60	48	12	64	65	-1		
2026-27	60	48	12	64	56	8		
2027-28	60	48	12	64	69	-5		
2028-29	60	47	13	64	54	10		
2029-30	60	47	13	64	53	11		
2030-31	60	46	14	64	53	11		
2031-32	60	46	14	64	53	11		
2032-33	60	45	15	64	52	12		

School name	Year R places	Year 3 places
St Matthew's CofE Primary School	60	60
Hatchlands Primary School	60	60
Wray Common Primary School	60	60
St Joseph's Catholic Primary School, Redhill	90	90
Total places in planning area	270	270

Кеу	
	Over 5 surplus places
	Between -5 deficit and 5 surplus places
	Over -5 deficit places

School name	Year R places	Year 3 places
Salfords Primary School	60	0 60
Earlswood Infant and Nursery School	120	
Earlswood Junior School		120
St John's Primary School	30) 30
Total places in planning area	210	210

Key	
	Over 5 surplus places
	Between -5 deficit and 5 surplus places
	Over -5 deficit places

School name	Year R places	Year 3 places		
Lime Tree Primary School	60	60		
Merstham Primary School	30	30		
Furzefield Primary School	60	60		
Royal Alexandra and Albert School		60		
Total places in planning area	150	210		

Кеу	
	Over 5 surplus places
	Between -5 deficit and 5 surplus places
	Over -5 deficit places

School name	Year R Places	Year 3 Places
North Downs Primary School	60	4
Total places in planning area	60	4

Key										
	Over 5 surplus places									
	Between -5 deficit and 5 surplus places									
	Over -5 deficit places									



10

Residence Based Forecasts

The residence-based report shows pupils living in a particular ward who are expected to need a mainstream school place anywhere in Surrey. Only pupils expected to attend mainstream schools in Surrey are included. Pupils expected to attend schools in neighbouring boroughs within Surrey County Council are included but pupils expected to attend a specialist school or SEN (Special Educational Needs) Unit in Surrey or attend any out of county or independent school are not included.

Figure 5 shows the number of year R pupils living in each of the local wards surrounding Reigate who attended any mainstream school in Surrey in the previous 4 years and what the expected change is over the next 4 years. The table shows there is expected to be a decrease in the number of places needed in all wards represented on the table apart from Redhill East.

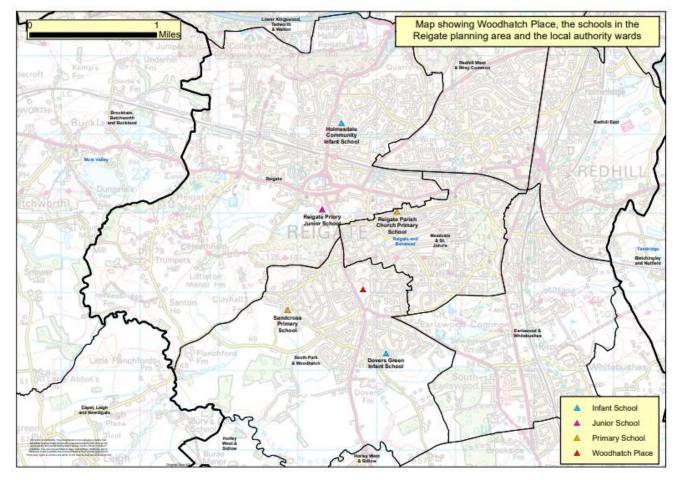
Figure 5: Residence based report showing number of pupils in year R living in each ward who attended a mainstream school in Surrey in the last 4 years against the number forecast to need a year R place for the next 4 years.

										Averages		Incr	ease
Planning										2020 -	2024-	Number	
Area	Ward	2020-21	2021-22	2022-23	2023-24	2024-25	2025-26	2026-27	2027-28	2023	2028	of pupils	Percent
	South Park & Woodhatch	126	150	108	90	94	112	109	109	118	6 105.9	-12.7	-11%
Delimite	Meadvale & St John's	111	93	96	88	84	93	89	88	97	0 88.7	-8.3	-9%
Reigate	Reigate	100	83	90	103	85	95	92	93	93	9 91.4	-2.6	-3%
	Totals	337	326	294	281	263	300	290	291	30	9 286	-24	-8%
	Redhill East	134	119	116	126	115	143	138	136	123	8 133.3	9.5	8%
Redhill	Redhill West & Wray Common	106	118	132	138	109	104	101	102	123	5 104.0	-19.5	-16%
	Totals	240	237	248	264	225	247	239	238	24	7 237	-10	-4%
Earlswood & Salfords	Earlswood & Whitebushes	133	111	142	143	116	137	134	134	132	4 130.0	-2.4	-2%
Merstham	Hooley, Merstham & Netherne	125	132	134	124	105	135	129	128	128	7 124.1	-4.6	-4%

Figure 6 shows the number of year R pupils living in each of the local wards surrounding Reigate who attended any mainstream school in Surrey in the previous 4 years and the forecasts up to 2031/32. The table shows there is expected to be a decrease in the number of places needed by pupils in most wards represented on the table, between the first year of the forecast (2023/24) and the last year (2032/33). The only area with an increase is the wards close to the pupil planning area of Reigate, however this is based on a 16% expected increase in Southpark & Woodhatch which is following a decrease in numbers and not expected to increase to pupil numbers in 2020/21 and 2021/22.

Figure 6: Residence based report showing number of pupils in year R living in each ward who attended a mainstream school in Surrey in the last 3 years and the forecasts for up to 2032/33

																				Diffe	rence
Planning Area	Ward	2020-21	2021-22	2022-23	2023-24	2024-25	2025-26	2026-27	2027-28	2028-29	2029-30	2030-31	2031-32	2032-33	Number of pupils	Percent					
	South Park & Woodhatch	126	150	108	90	94	112	109	109	111	110	109	107	105	14	16%					
Reigate	Meadvale & St John's	111	93	96	88	84	93	89	88	87	86	86	85	85	-3	-3%					
Reigate	Reigate	100	83	90	103	85	95	92	93	94	94	95	96	97	-6	-5%					
	Totals	337	326	294	281	263	300	290	291	292	291	290	289	287	6	2%					
	Redhill East	134	119	116	126	115	143	138	136	134	133	133	132	130	4	3%					
Redhill	Redhill West & Wray Common	106	118	132	138	109	104	101	102	102	102	102	102	103	-35	-26%					
	Totals	240	237	248	264	225	247	239	238	237	235	234	234	233	-31	-12%					
Earlswood & Salfords	Earlswood & Whitebushes	133	111	142			137	134	134	133	132	132	132	132	-12	-8%					
					Pa	ige §	34														
Merstham	Hooley, Merstham & Netherne	125	132	134	124	90 ₁₀₅	135	129	128	127	124	121	118	117	-7	-5%					



Map 3: Map of schools in the primary planning area of Reigate against local wards

Reigate Priory Junior School is in the Reigate ward, close to the borders of South Park & Woodhatch, Meadvale & St Johns and Redhill West & Wray Common. The trends across these wards follow national trends in that the number of pupils needing a school place is expected to fall in comparison to the previous 5 years. Both the school-based and residence-based reports show a sustained need for around 300 places per year group (10FE) in the Reigate planning Area.



This page is intentionally left blank